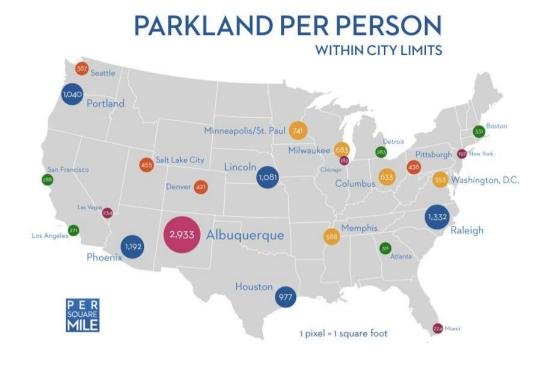
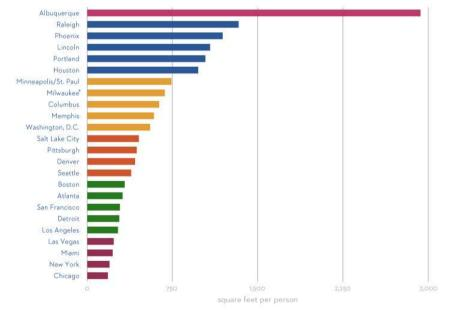
Major Public Open Space On the City's West Side



Photos by Bill Pentler





* Mileaulase ancompasses the county park system and entre-population of Mileaulase County.

Sourceas U.S. Corrians: The Trust-for the Public Lond point City Park Partic, Salk Lake City Parks and Public Lands.

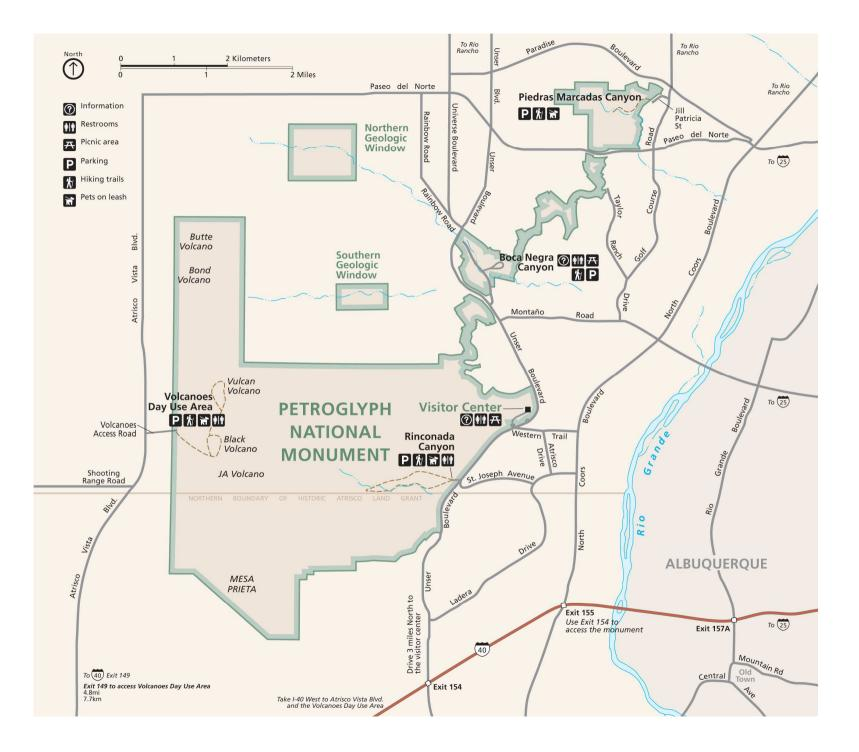
City Open Space Lands and Facilities West of Coors

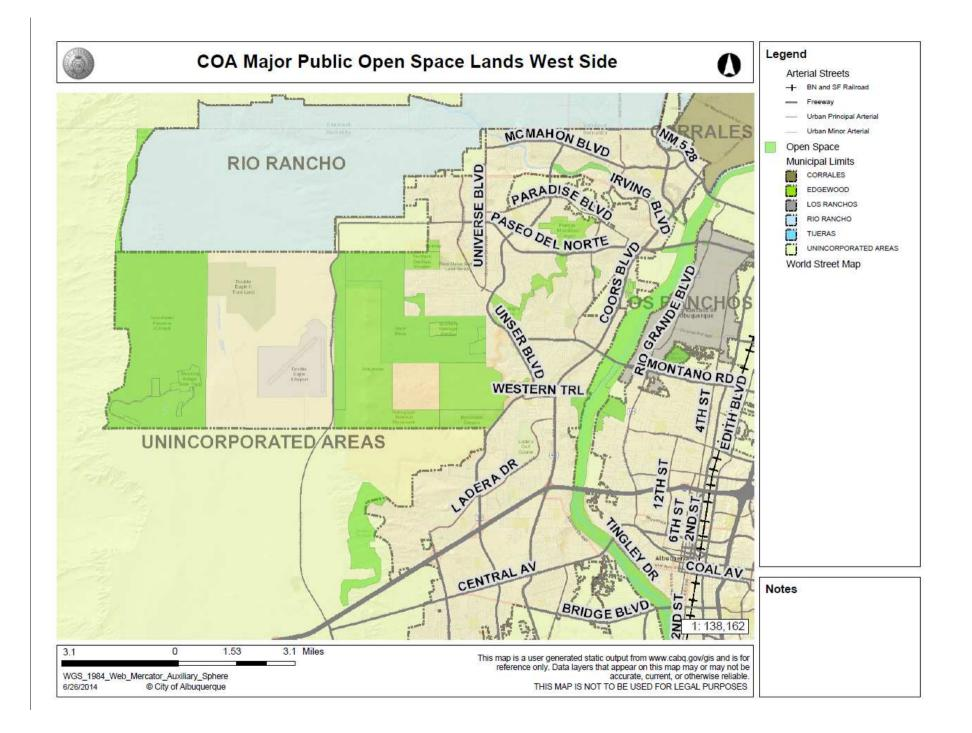
- West Mesa Open Space
- Petroglyph National Monument
 - North Geologic Window
 - South Geologic Window
 - Piedras Marcadas Canyon
 - Boca Negra Canyon
- Grasslands Preserve
- Calabacillas Arroyo
- Los Metates
- Atrisco Terrace

Open Space Facilities

Facilities West of Coors Blvd.

- Boca Negra Canyon
- Calabacillas Arroyo
- Shooting Range State Park
- Boca Negra Horseman's Complex
- George J. Maloof Memorial Air Park
- Paseo de la Mesa Multi-use Trail
- Boca Negra Multi-use Trail






Multi-Use Trails



Paseo de La Mesa



Shooting Range State Park



The Boca Negra Horseman's Complex

- Two 200x300 foot arenas
- Three miles of jumps (including one water jump)
- A 60 foot round corral
- A clubhouse





George J. Maloof Memorial Air Park







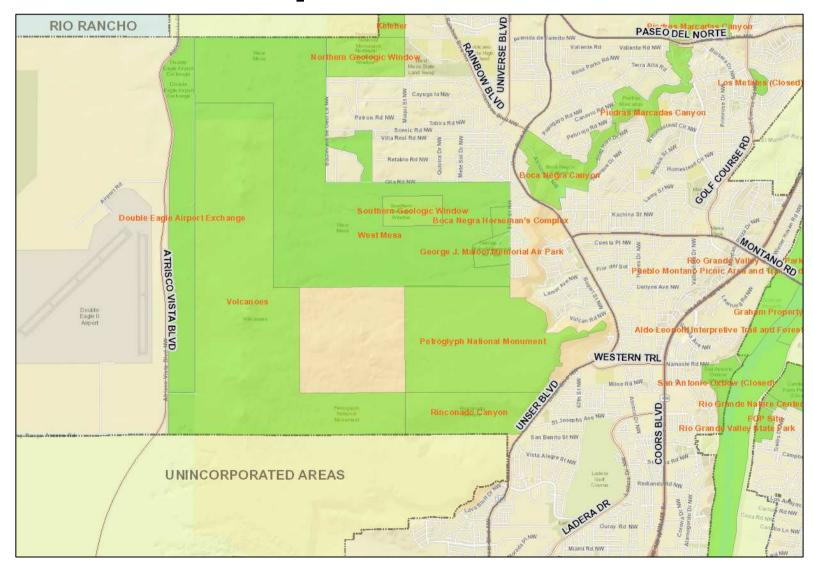
Open Space Lands NW Area Detail





The Albuquerque Volcanoes The fissure or crack is over 5 miles (8 kilometers) long.

West Side Major Public Open Space Detail



17 mile long mesa and Volcanic Escarpment



MPOS near Double Eagle Airport



Management Goals and Policies

The 1999 City of Albuquerque Major Public Open Space Facility Plan

is the principle document used for decision making on Open Space lands.

Albuquerque/Bernalillo County Comprehensive Plan

Main Planning Policies

- Conserve natural resources and environmental features
- Provide opportunities for education and recreation
- Multi-use trails and trail corridors
- Shape the Urban Form
- Conserve archaeological and cultural resources
- Protect the public from erosion, flooding, etc.

Cleanup of Historic Trash Dumping Sites



Volunteer Cleanup Projects








Volunteer Cleanup Projects

Boca Negra Canyon

Issues with Erosion in the Petroglyph National Monument



Multi-use Trails





Protection of Cultural Resources













Other Management Documents/ Policies

- Agreement with the Albuquerque Metropolitan Arroyo Flood Control Authority (AMAFCA)
- The Facility Plan for Arroyos
- Northwest Mesa Escarpment Plan
- The Trails and Bikeways Facility Plan
- Petroglyph Monument General Management Plan



Kent Swanson, <u>kswanson@cabq.gov</u>

Jim Sattler, jsattler@cabq.gov

505-452-5200